### **APPLE - IPHONE / TABLETS**

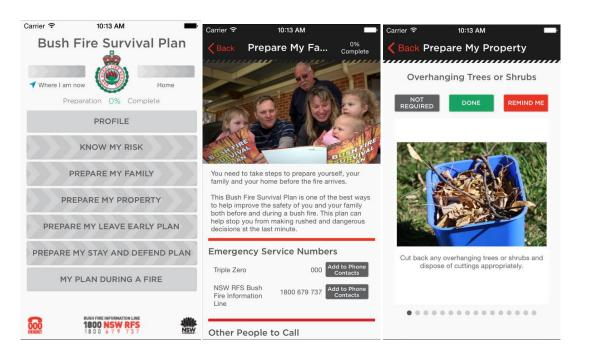
## **MyFirePlan**

https://itunes.apple.com/au/app/myfireplan/id726634175?mt=8

#### By NSW Rural Fire Service

#### Description

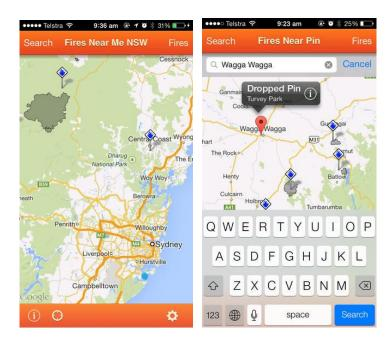
Bush fires are a part of living in Australia. That's why you need to make a Bush Fire Survival Plan. MyFirePlan from the NSW RFS will help you prepare your home and family for bush fires.



## Fires Near Me NSW

By NSW Rural Fire Service

https://itunes.apple.com/au/app/fires-near-me-nsw/id370891827?mt=8

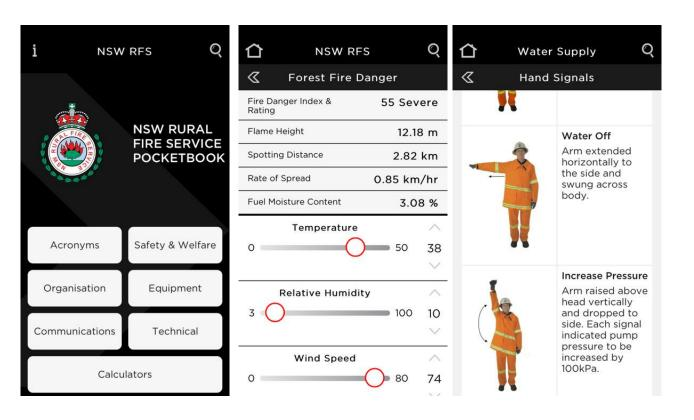


# **NSW RFS Firefighters' Pocketbook**

https://itunes.apple.com/au/app/nsw-rfs-firefighters-pocketbook/id872370884?mt=8

### By NSW Rural Fire Service

The NSW Rural Fire Service Firefighters' Pocketbook is designed as a fast, easy reference guide to key concepts for NSW RFS volunteer firefighters and staff.



## Bush Fire Bulletin for iPad

https://itunes.apple.com/au/app/bush-fire-bulletin-for-ipad/id914409810?mt=8

### By NSW Rural Fire Service

The Bush Fire Bulletin is the official journal of the NSW Rural Fire Service and has been in circulation for 60 years. The first issue was published on 1 September 1952.



# **RFSBuddy**

https://itunes.apple.com/au/app/rfsbuddy/id769997884?mt=8

# Description

GPS Mapping Co-ordinates - Record & Share, Field Notes, Movement Tracking & Handbook



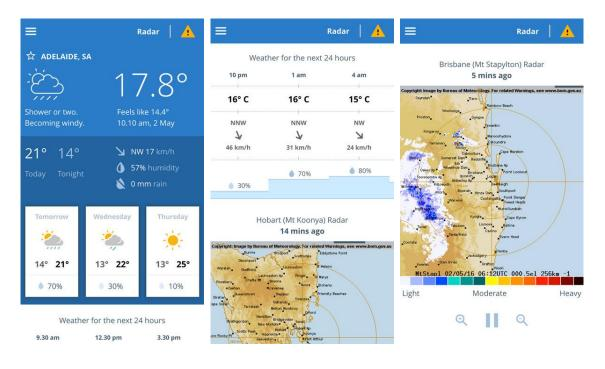
## **BOM Weather**

By Bureau of Meteorology

https://itunes.apple.com/au/app/bom-weather/id1100096880?mt=8

# Description

BOM Weather is the Bureau of Meteorology's weather app, giving you the most accurate weather information as you move around.





Website: http://www.ala.org.au/

The Atlas of Living Australia (ALA) is a free online resource, which provides access to a wealth of information about Australia's biodiversity.

The type of information available includes species occurrence records (based on field observations, specimens from biological collections, and surveys), photographs, sound recordings, maps, molecular data, and links to additional literature.

Powerful mapping tools allow users to explore and analyse this information in a myriad of ways. The ALA is used for research, environmental monitoring, conservation planning and management, education, Citizen Science, and biosecurity activities.

#### **ALA Mobile app**

In addition to the <u>mobile version of the ALA website</u>, the ALA provides a dedicated mobile app you can install on your smart phone.



#### http://www.rfs.nsw.gov.au/resources/bush-fire-bulletin

The eBulletin is a monthly email newsletter for all members of the NSW RFS – volunteers and staff. The eBulletin promotes Service initiatives, programs and activities as well as issues confronting the Service, in the interests of all members. If you have content for an upcoming issue, email us at: <a href="mailto:enews@rfs.nsw.gov.au">enews@rfs.nsw.gov.au</a>. Members can <a href="mailto:subscribe">subscribe</a> to the eBulletin.

#### How to subscribe

- Postal mailing (free): Email your postal details to bush.fire.bulletin@rfs.nsw.gov.au
- Download the Bulletin as a PDF or view the magazine as a flipbook.



# **Emergency AUS**

### By Gridstone Pty Ltd

https://itunes.apple.com/au/app/emergency-aus/id567636545?mt=8

### Description

Australians face disasters every year. When your time comes, how will you stay informed? Emergency AUS delivers warning and incident information issued by official agencies across Australia. The 'must have' app for all Australians and visitors to help you get informed and stay up-to-date with emergencies that can impact you and your loved ones.

Providing you with real-time access to official warnings, incident reports and public Sensory Observations™ to aid in better decision making during emergencies and disasters. By bringing together emergency information from over 25 emergency service agencies and accessing observations submitted by the public, Emergency AUS delivers unparalleled emergency intelligence to residents, tourists and visitors.

